

How Cities, Counties, and Special Districts Can Work Together: The Deschutes Basin example

October 6, 2022 League of Oregon Cities Bend, Oregon







Scott Aycock, CED Director, COIC – Moderator

Kate Fitzpatrick, Executive Director, Deschutes River Conservancy
Steve Johnson, District Manager, Arnold Irrigation District (DBWC Co-Chair)
Joshua Wedding, Water Utilities Manager, City of Redmond
Commissioner Phil Chang, Deschutes County (DBWC Co-Chair)



- Background of collaboration in the Deschutes Basin
 The Deschutes Basin Water Collaborative www.coic.org/dbwc
- Collaboration agriculture and urbanization
- Community water needs and challenges
- Land Use/unincorporated areas and wrap-up

Q&A (at end – but we will take clarifying questions throughout)



Deschutes River Headwaters: Little Lava Lake

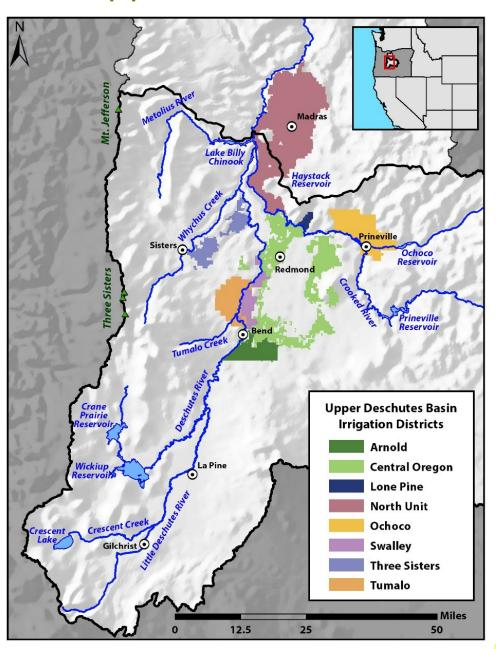
Source:

Underground springs and snowmelt

Major Tributaries:

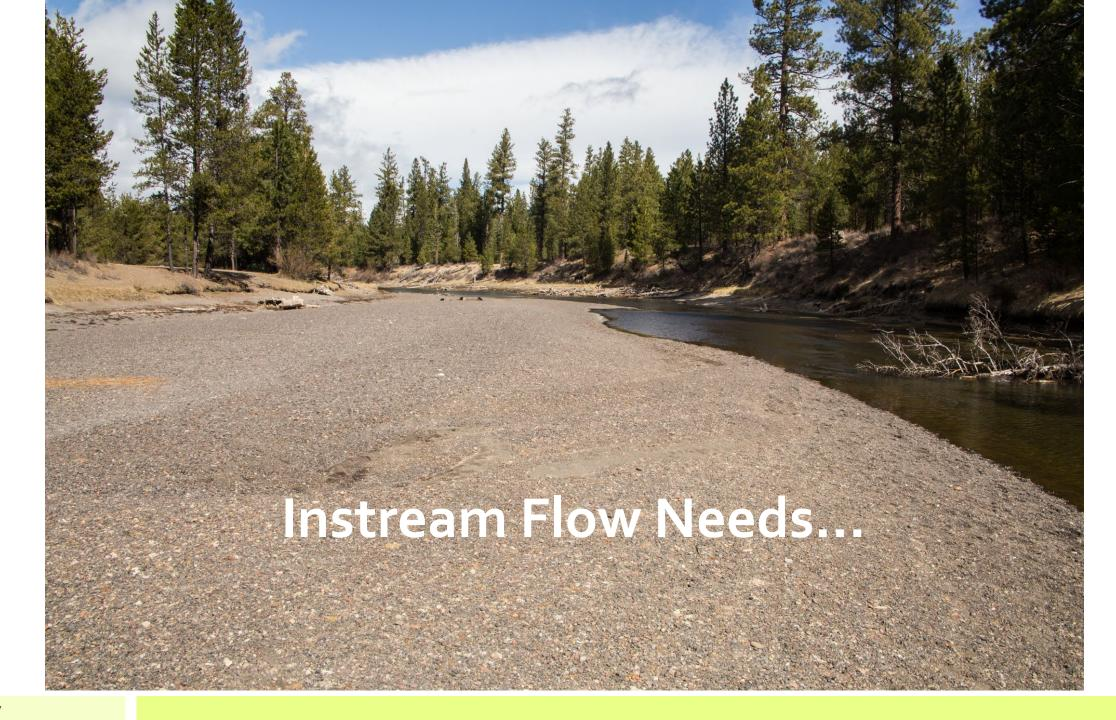
Crooked River
Whychus Creek
Metolius River
Tumalo Creek
Bridge Creek

Upper Deschutes Basin





Why Collaborate?

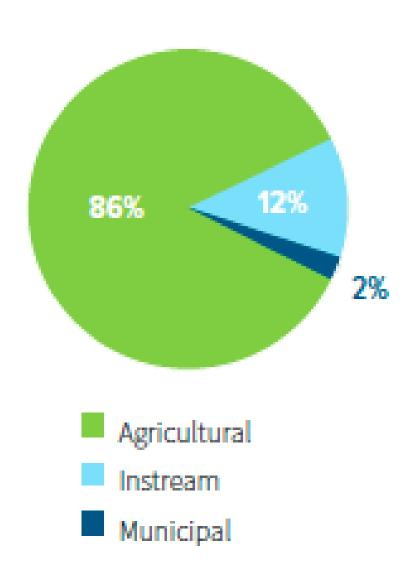




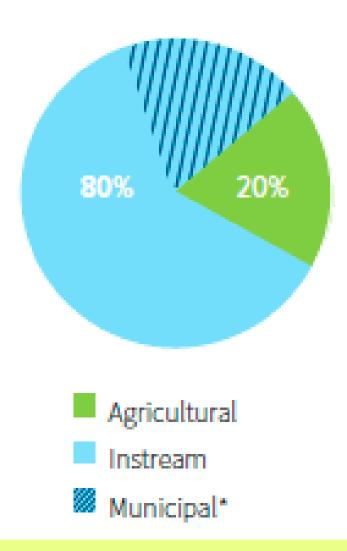


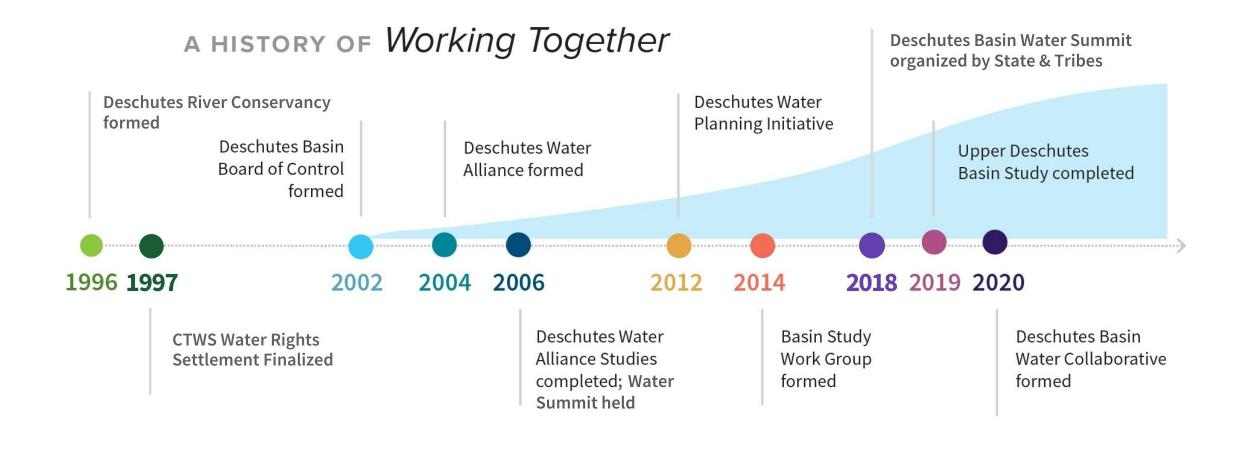


Current Water Rights Distribution



Projected Unmet Needs in Average Year





Accomplishments

- Water supply generated for cities through water rights transfers
 - •6,200 acre-feet permanent credits
 - •1,350 acre-feet temporary credits
 - •Increasing streamflow ~75 cubic feet per second
- ~100 miles of irrigation canals piped, improved water supplies & infrastructure
 - ~100 miles of irrigation canals piped, improved water supplies & infrastructure
- 300 cubic feet per second restored to basin streams
- >\$200M public investment in basin water
- Community cohesion & resilience



More than 40 member organizations

Deschutes Basin Water Collaborative Members

Oregon Governor's Office
Oregon Dept. of Agriculture
Oregon Dept. of Environmental Quality
Oregon Dept. of Fish & Wildlife
Oregon Water Resources Dept.
US Fish & Wildlife Service
US Forest Service
Oregon Environmental Council
Arnold Irrigation District
Central Oregon Irrigation District
Lone Pine Irrigation District

North Unit Irrigation District Deschutes Soil & Water Conservation District Central Oregon Intergovernmental Council Confederated Tribes of Warm Springs League of Women Voters - Deschutes County Central Oregon Cities Organization Avion Water Company Ochoco Irrigation District Water for Life City of Bend City of La Pine City of Prineville City of Redmond Crook County Jefferson County Central Oregon LandWatch Central Oregon Informed Angler

Crooked River Watershed Council
Deschutes River Conservancy
Great Old Broads for Wilderness
Oregon Natural Desert Association; Sunriver Anglers
Trout Unlimited – Deschutes Redband Chapter
Trout Unlimited (State Office)
Upper Deschutes Watershed Council
WaterWatch of Oregon
Portland General Electric
Coalition for the Deschutes



DWBC Priority Actions



Accelerate Implementation



Develop a Comprehensive Water Management Plan



Leverage Funding



Support Policies that Advance DBWC Goals and Consensus Agreements



Moving Forward:

Expand forum to address issues in other river reaches and tributaries



One jurisdictions land use affects anothers water

- Water Quality
- Flooding
- Groundwater or Streamflow Declines
- Agricultural Land Conversation and Water Rights

Collaboration and Coordination

Potential for conflict – Need for convening

- OWRD Place Based Water Planning Pilots
- AOC County Solutions Program
- Other models earlier examples
 - Hood River basin
 - Deschutes basin



Q and A



Scott Aycock, COIC – scotta@coic.org

Kate Fitzpatrick, DRC - kate@deschutesriver.org
Steve Johnson, AID - stevejohnson@arnoldirrigationdistrict.com
Joshua Wedding, COR - joshua.wedding@redmondoregon.gov
Commissioner Phil Chang - phil.chang@deschutes.org